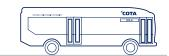
## **MOVING YOU FORWARD**



#### **FARES**

STANDARD, FREQUENT, RUSH HOUR Free transfers valid for two hours	\$2
CHILDREN AGES 5-12 Ages 4 and under ride at no cost	\$1
WITH ADA CARD	No Fare
DAYPASS	\$4.50
31-DAY PASS	\$62

Half-price fares are available for Seniors, Veterans, Key ID holders and those on Income Assistance. For more information about discounts, passes and fare capping, visit COTA.com/fares.

#### TRANSIT APP

Download the Transit app to plan, track and pay for your trips.

#### Only pay for what you use!

Fares are capped at \$4.50 a day or \$62/month when you use the app or a COTA Smartcard.



COTA.com/transitapp

#### VEHICLE FREQUENCY

#### STANDARD

Mon-Fri: 5 a.m.-11 p.m. Sat, Sun: 5 a.m.-10 p.m. Departure times

16-60 minutes apart

#### **FREQUENT**

Mon-Fri: 5 a.m.-11 p.m. Sat, Sun: 5 a.m.-10 p.m. Departure times

15 minutes or less

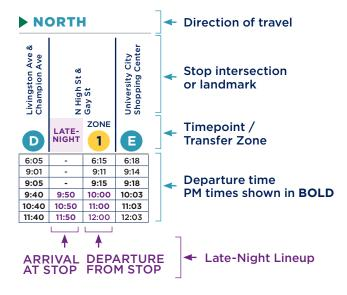
## **RUSH HOUR**

Mon-Fri: 6:30-9 a.m. 3-6 p.m.

#### **HOLIDAY SERVICE**

**Please note:** COTA observes Sunday schedules on holidays, including New Year's Day, Martin Luther King Jr. Day, Memorial Day, Juneteenth, Independence Day, Labor Day, Thanksgiving and Christmas.

#### **USING YOUR SCHEDULE**



Lineups are times when most major lines arrive Downtown at the same time for transfers, occurring all day Sunday and after 9 p.m. Monday-Saturday. See schedule for times.

#### **BE PREPARED**

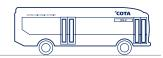
#### **KNOW YOUR:**

- · Line number
- Departure time and location
- Destination

#### **MAKE SURE TO:**

- · Arrive at your stop five minutes early.
- Be visible step outside of the shelter if you are in one and remain close to the transit stop sign.
- The line number and destination are located on the vehicle's front windshield.
- Have fare ready (cash, COTA Smartcard or Transit app on your smartphone).
- If transferring later, ask your Operator for a transfer pass before paying.
- Motion to the Operator as your transit vehicle approaches.
- Use the yellow cord over your seat's window when approaching your stop. Exit through the rear door.

# **LINE 43 MAP**





### LOCAL DESTINATIONS

- · Westerville Park and Ride
- · Mount Carmel St. Ann's
- Northland Transit Center
- Downtown Columbus

SOUTH MOND						Y-FR	IDAY
Westerville Park and Ride	State St & E Walnut St	Schrock Rd & Park Meadow Rd	Northland Transit Center (Bay 6)	Cleveland Ave & Schrock Rd	N High St & W Long St	N High St & W Broad St	COTA Transit Terminal Bay 6
	H	G	E	F	D	В	A
7:06	-	-	-	7:09	7:34	7:35	7:40
4:51	4:56	5:00	5:13	-	5:35	5:36	5:41

Beyond this point, transit vehicles may run UP TO FIVE MINUTES EARLY.

NORTH			MONDAY-FRIDAY				
COTA Transit Terminal Bay 6	N High St & E Broad St	N High St & E Long St	Northland Transit Center (Bay 6)	Schrock Rd & Park Meadow Rd	State St & E Walnut St	Cleveland Ave & Schrock Rd	Westerville Park and Ride
A	В	C	E	G	H	F	
6:45	6:49	6:50	7:10	7:18	7:22	-	7:26
5:05	5:09	5:10	-	-	-	5:40	5:45
			Beyond this point, transit vehicles				

may run UP TO FIVE MINUTES EARLY.

PM times shown in **BOLD**